Using Senses to Support Trans-boundary decision making processes

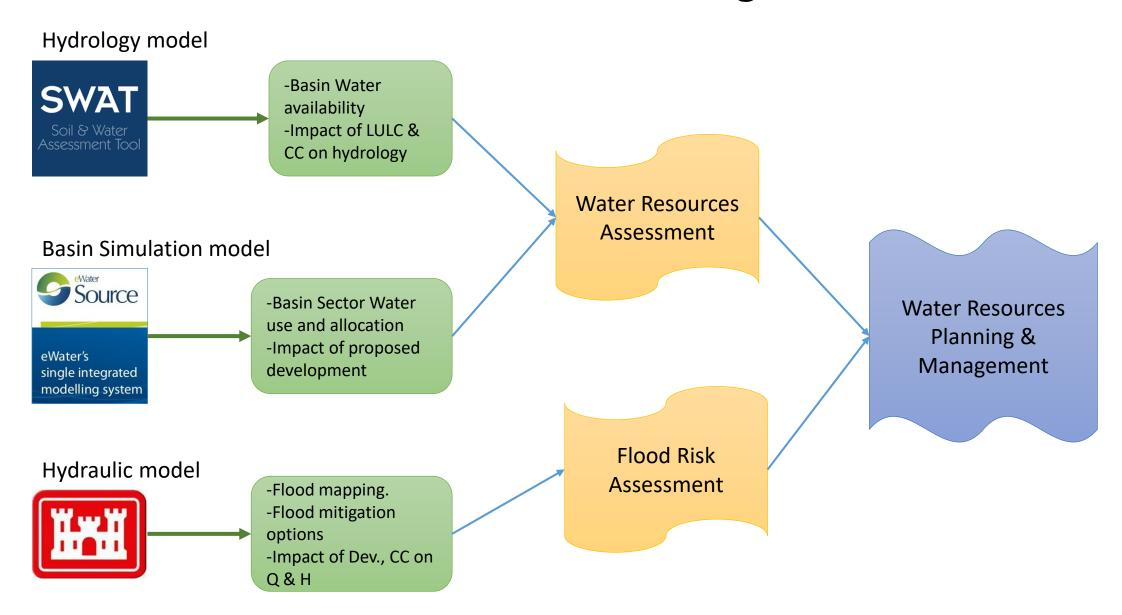
"Water Resources Modeling Application"

Presented by: Oulaphone Ongkeo

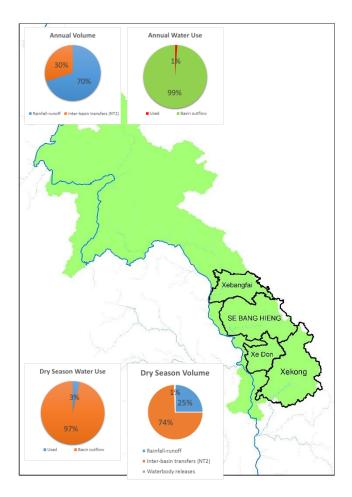
Natural Resources and Environment Research Institute

MONRE, Lao PDR

Water Resources Modeling Tools



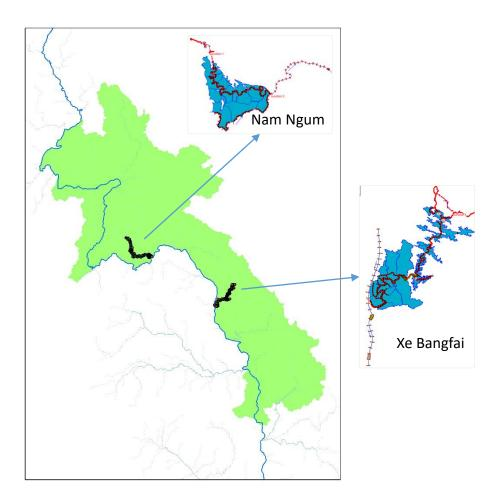
Hydrology & Basin Simulation Model Application for Water Resources Assessment:



Limitation of Basin Simulation Model Application:

- -Climate Data
- -Discharge data for calibration
- -Sector Water use data: Hydropower, Irrigation, Industry,...

Hydraulic Model Application for Flood Assessment



Limitation of Hydraulic Model Application:

- -Topographic and River cross-section data
- -Water level for calibration & flooded map for verification

Thank you for your attention