
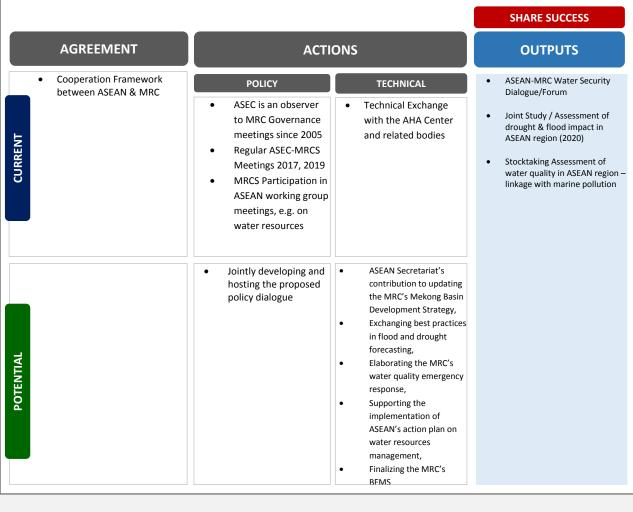
Partnership with Mekong-related Cooperation Frameworks





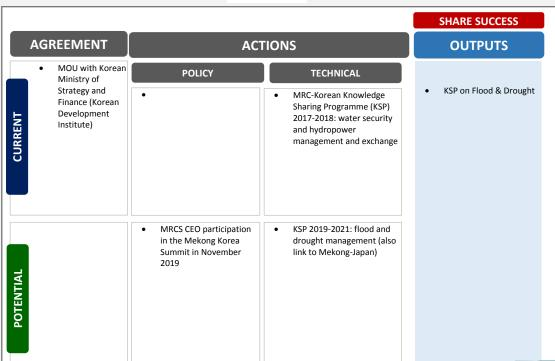




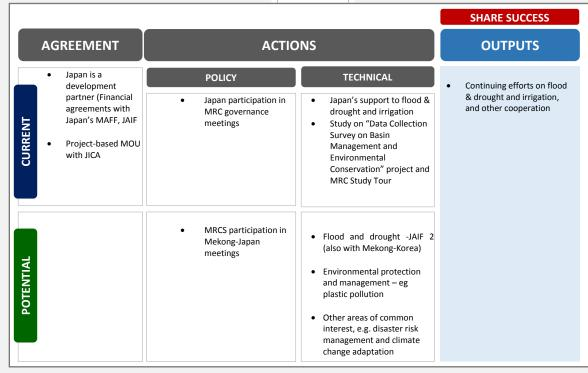


			SHARE SUCCESS
AGREEMENT	ACTIONS		OUTPUTS
MOU with Mississippi River Commission/USACE US is a development partner of MRC	MRCS Participation in the Friends of the Mekong	Collaboration with various LMI programmes, e.g. SERVIR Mekong for the application of satellite data and geospatial technologies MRC-Mississippi River Commission/USACE exchanges and technical support through the LMI Sister-River partnership program US Water Expert Program	 Enhanced drought monitoring system Enhanced MRC's data and information system
POIENIAL		Satellite data and geospatial technologies Improving data management and sharing Contribution to the MRC's data and information system reinvigoration	










ACMECS

SHARE SUCCESS



MLC				
			SHARE SUCCESS	
AGREEMENT	ACTIONS		OUTPUTS	
CURRENT	MRCS as an observer to the joint working group on water resources management	Joint research on hydrological impacts of the Lancang hydropower cascade on downstream extreme events (MRC – LMWRCC/ China – IWMI) Technical exchanges	 Joint Research /study Chapter on Lancang in the Basin Development Strategy JRP / staff secondment Enhanced information sharing and notification 	
MOU with Lancang Mekong Water Resources Cooperation Center (LMWRCC) The second of the seco	MRCS participating in MLC Water Ministerial Meeting (and back to back MRC Council Visit to China)	With LMWRCC: • experience sharing, information exchange, • monitoring, • joint assessment and joint research and study, • knowledge management and associated capacity building relating to water and related resources development and management • facilitating policy dialogue and technical exchanges • contribution to the updating the MRC's Mekong Basin Development Strategy (e.g. chapter on Lancang)		